Adopted Work Program

Detailed Map and Table Set



FY 2018/2019 through FY 2022/2023







																Adop	oted Wo	ork Pro	gram
TIER	District	FM#	COUNTY	EA ON UTV	0040					50		TOTAL COS			001	TOTAL SUN TRAIL	OTHER STATE, FEDERAL	TOTAL LOCAL	GRAND TOTAL
NAME		ITEMSEG	NAME	FACILITY	2019	2020	2021	2022	2023	FS	PDE	PE	ENV	ROW	CON	FUNDS	FUNDS	FUNDS	
C2C	5	4364331	Orange	ORANGE COUNTY GAP SEGMENT 2 FROM HIAWASSEE RD TO NORTH OF SR 414	\$230,000	\$575,000	\$675,000	\$440,000	\$6,202,333	\$0	\$0	\$0	\$0	\$2,197,052	\$5,925,281	\$2,197,052	\$5,925,281	\$0	\$8,122,333
C2C	7	4357201	Hernando	GOOD NEIGHBOR TRL CONNECTOR FM W OF SUNCOAST PKWY TO SR 50/CORTEZ BLVD	\$2,239,221	\$5,082,979	\$0	\$0	\$0	\$0	\$0	\$0	\$0	\$2,239,221	\$5,082,979	\$6,692,920	\$629,280	\$0	\$7,322,200
C2C	7	4372642	Hernando	GOOD NEIGHBOR TRAIL GAP FR W OF SR 50/CORTEZ BLVD TO GOOD NEIGHBOR TR	\$3,027,970	\$3,122,030	\$0	\$16,385,891	\$0	\$0	\$150,000	\$0	\$0	\$6,000,000	\$16,385,891	\$20,762,064	\$1,773,827	\$0	\$22,535,891
SJR2C	5	4398731	Flagler	SR A1A FROM S 26TH ST TO N 9TH ST	\$0	\$0	\$2,500,000	\$0	\$0	\$0	\$0	\$2,500,000	\$0	\$0	\$0	\$2,500,000	\$0	\$0	\$2,500,000
SJR2C	5	4390393	Volusia	US 17/92 FROM BENSON JUNCTION RD TO W HIGHBANKS RD. W OF SULLIVAN PARK	\$2,225,000	\$0	\$0	\$0	\$0	\$0	\$0	\$0	\$0	\$0	\$2,225,000	\$2,225,000	\$0	\$0	\$2,225,000
SJR2C	5	4398621	Volusia	US 1 FROM KENNEDY PARKWAY TO DALE AVE	\$0	\$0	\$2,349,000	\$0	\$5,889,945	\$0	\$0	\$2,349,000	\$0	\$0	\$5,889,945	\$8,238,945	\$0	\$0	\$8,238,945
SJR2C	5	4398641	Volusia	ST JOHNS RIVER TO SEA LOOP MYRTLE AVE FROM 10TH ST TO SR 44/LYTLE AVE	\$0	\$375,000	\$0	\$315,000	\$75,574	\$0	\$0	\$0	\$0	\$765,574	\$0	\$765,574	\$0	\$0	\$765,574
SJR2C	5	4398651	Volusia	ST JOHNS RIVER TO SEA LOOP US 1 FROM SR 44/LYTLE AVE TO BEVILLE RD	\$3,500,000	\$0	\$0	\$0	\$0	\$0	\$0	\$3,500,000	\$0	\$0	\$0	\$3,500,000	\$0	\$0	\$3,500,000
SJR2C	5	4398701	Volusia	ST JOHNS RIVER TO SEA LOOP BALLOUGH BRIDGE	\$100,000	\$0	\$0	\$0	\$0	\$0	\$0	\$0	\$0	\$0	\$100,000	\$100,000	\$0	\$0	\$100,000
SJR2C	5	4398741	Volusia	ST JOHNS RIVER TO SEA LOOP FROM LAKE BERESFORD PARK TO GRAND AVE	\$0	\$2,143,988	\$0	\$0	\$8,156,025	\$0	\$0	\$2,143,988	\$0	\$0	\$8,156,025	\$10,300,013	\$0	\$0	\$10,300,013
SJR2C	5	4398751	Volusia	ST JOHNS RIVER TO SEA LOOP FROM GRAND AVE/BAXTER ST TO SR 15 (US 17)	\$400,000	\$4,500,000	\$0	\$0	\$0	\$0	\$0	\$0	\$0	\$400,000	\$4,500,000	\$4,900,000	\$0	\$0	\$4,900,000
SJR2C	5	4398761	Volusia	SR 15 (US 17) FROM SR 40 TO PUTNAM COUNTY LINE	\$0	\$0	\$2,835,000	\$0	\$0	\$0	\$0	\$2,835,000	\$0	\$0	\$0	\$2,835,000	\$0	\$0	\$2,835,000
				ANNUAL TOTALS	\$11,722,191	\$15,798,997	\$8,359,000	\$17,140,891	\$20,323,877	\$0	\$150,000	\$13,327,988	\$0	\$11,601,847	\$48,265,121	\$65,016,568	\$8,328,388	\$0	\$73,344,956

FGEND

Adopted Work Program

FY 2018/2019 thru 2022/2023 As of 7/1/2018

FS= Feasibility Study; Phase Group - 1 and Phase Type - all but 1 and 9;

PDE= Project Development Environmental; Phase Group - 2 and Phase Type - all but 1 and 9; PE= Preliminary Engineering; Phase Group - 3; Phase Type - all but 1 and 9; ENV= Environmental/Mitigation: Phase Group - C; Phase Type - all but 1 and 9;

ROW= Right-of-Way; Phase Group - 4 and all Phase Type - all but 1 and 9;

CON + CEI= Construction and Support (may include Grants); Phase Group - 5, 6 and Phase Type - all but 1 and 9.

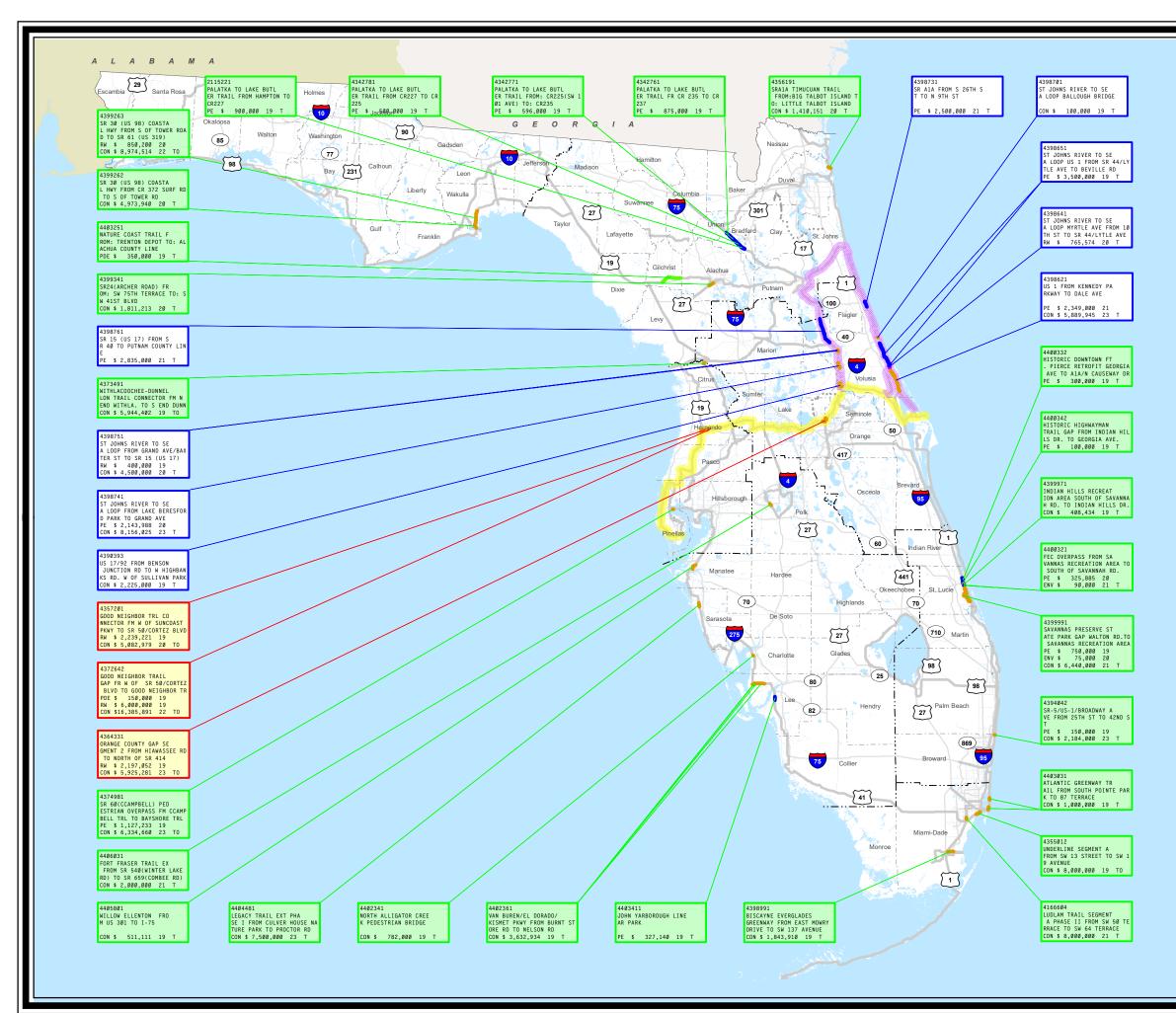
#### NOTES

- (1) Tiers: C2C Coast to Coast; SJR2C St. Johns River to Sea Loop; IND Individual; (2) Project costs are subject to change;
- (3) In the IND category, an allocation to one project phase is not a guarantee of commitment to allocations for future phases;
- (4) SUN Trail allocations have "TLWR" as the fund code; (5) "Other State, Federal funds" are non-TLWR funds administered by FDOT;
- another state agency, etc.

State of Florida Department of Transportation







	Strategic 1	Develop	MENT	SUNTRAL
Shared-		nmoto Progra	rized (Sl Im	JN)
	Stat	ewide		
State	of Florida Depa Systems Impl			
Ado	pted W	ork P	rogram	
	FY 2018/2019 as of	through 2 July 1, 201	•	
– LEGEND				
Project Pha	se			
Feasi	bility Study			
Proje	ct Developme	nt & Enviro	onment	
Preli	ninary Engine	ering		
Righ	t of Way			
Cons	truction + CEI			
	o-mile Buffer o o-mile Buffer o		Coast River - to - Sea	Loop
	Item #	H ST FROM 350	Tag for Regional	
Desc Phase, Dolla	ription Amount	2,767 18	Coast to Coast (C20 Project	;)
and Fisca	I Year CON \$	103,320 18 T	Tag for Regional	
Desc	ription ST	2,767 18	St. Johns River - to Project	· Sea Loop
Phase, Dolla and Fisca	I Year CON 5	103,320 18 T		
Desc	ription	H ST FROM 350 DUTH OF 2ND ST TO 2	Tag for Individual Project	
Phase, Dolla and Fisca	CON S	2,767 18 103,320 18 T	T = TLWR Funds O = Other Funds	
- NOTES -			L = Local Funds	
<ul> <li>(1) In the individual tra commitment to allo</li> <li>(2) Project costs are si</li> </ul>	cations for future ph		oject phase is not a g	juarantee of
<ul><li>(3) Projects are color of</li><li>(4) Project phases with</li></ul>	oded by the last fu		Adopted Work Progra	am are
not depicted. (5) As illustrated, the S Trails System Prior				enways and
Source: Florida Department of				
-Systems Implement	ation Office			
SUN Trail N			Water	
— Highways			++- Railroads	
Planned SIS	roads		County Bou	Indaries
	50 25	0		50
		Miles	3	<b>—</b>
S Document Path: \\COdata\shares\CO\\SD\C	TPP\Planning\SIS\ProjRecurring\Sun1			inds_Statewide.mxd



																Adop	ted Wo	ork Prog	gram
TIER	District	FM#	COUNTY				FISCAL YEAF					TOTAL COS				TOTAL SUN TRAIL	OTHER STATE, FEDERAL	TOTAL LOCAL	GRAND TOTAL
NAME	District	ITEMSEG	NAME	FACILITY	2019	2020	2021	2022	2023	FS	PDE	PE	ENV	ROW	CON	FUNDS	FUNDS	FUNDS	
IND	1	4402341	Charlotte	NORTH ALLIGATOR CREEK PEDESTRIAN BRIDGE	\$782,000	\$0	\$0	\$0	\$0	\$0	\$0	\$0	\$0	\$0	\$782,000	\$782,000	\$0	\$0	\$782,000
IND	1	4402361	Lee	VAN BUREN/EL DORADO/KISMET PKWY FROM BURNT STORE RD TO NELSON RD	\$3,632,934	\$0	\$0	\$0	\$0	\$0	\$0	\$0	\$0	\$0	\$3,632,934	\$3,632,934	\$0	\$0	\$3,632,934
IND	1	4403411	Lee	JOHN YARBOROUGH LINEAR PARK	\$327,140	\$0	\$0	\$0	\$0	\$0	\$0	\$327,140	\$0	\$0	\$0	\$327,140	\$0	\$0	\$327,140
IND	1	4405801	Manatee	WILLOW ELLENTON FROM US 301 TO I-75	\$511,111	\$0	\$0	\$0	\$0	\$0	\$0	\$0	\$0	\$0	\$511,111	\$511,111	\$0	\$0	\$511,111
IND	1	4406031	Polk	FORT FRASER TRAIL EX FROM SR 540(WINTER LAKE RD) TO SR 659(COMBEE RD)	\$0	\$0	\$2,000,000	\$0	\$0	\$0	\$0	\$0	\$0	\$0	\$2,000,000	\$2,000,000	\$0	\$0	\$2,000,000
IND	1	4404481	Sarasota	LEGACY TRAIL EXT PHASE I FROM CULVER HOUSE NATURE PARK TO PROCTOR RD	\$0	\$0	\$0	\$0	\$7,500,000	\$0	\$0	\$0	\$0	\$0	\$7,500,000	\$7,500,000	\$0	\$0	\$7,500,000
IND	2	4399341	Alachua	SR24(ARCHER ROAD) FROM: SW 75TH TERRACE TO: SW 41ST BLVD	\$0	\$1,811,213	\$0	\$0	\$0	\$0	\$0	\$0	\$0	\$0	\$1,811,213	\$1,811,213	\$0	\$0	\$1,811,213
IND	2	2115221	Bradford	PALATKA TO LAKE BUTLER TRAIL FROM HAMPTON TO CR227	\$900,000	\$0	\$0	\$0	\$0	\$0	\$0	\$900,000	\$0	\$0	\$0	\$900,000	\$0	\$0	\$900,000
IND	2	4342761	Bradford	PALATKA TO LAKE BUTLER TRAIL FR CR 235 TO CR 237	\$875,000	\$0	\$0	\$0	\$0	\$0	\$0	\$875,000	\$0	\$0	\$0	\$875,000	\$0	\$0	\$875,000
IND	2	4342771	Bradford	PALATKA TO LAKE BUTLER TRAIL FROM: CR225(SW 101 AVE) TO: CR235	\$596,000	\$0	\$0	\$0	\$0	\$0	\$0	\$596,000	\$0	\$0	\$0	\$596,000	\$0	\$0	\$596,000
IND	2	4342781	Bradford	PALATKA TO LAKE BUTLER TRAIL FROM CR227 TO CR225	\$500,000	\$0	\$0	\$0	\$0	\$0	\$0	\$500,000	\$0	\$0	\$0	\$500,000	\$0	\$0	\$500,000
IND	2	4356191	Duval	SRA1A TIMUCUAN TRAIL FROM:BIG TALBOT ISLAND TO: LITTLE TALBOT ISLAND	\$0	\$1,410,151	\$0	\$0	\$0	\$0	\$0	\$0	\$0	\$0	\$1,410,151	\$1,410,151	\$0	\$0	\$1,410,151
IND	2	4403251	Gilchrist	NATURE COAST TRAIL FROM: TRENTON DEPOT TO: ALACHUA COUNTY LINE	\$350,000	\$0	\$0	\$0	\$0	\$0	\$350,000	\$0	\$0	\$0	\$0	\$350,000	\$0	\$0	\$350,000
IND	3	4399262	Wakulla	SR 30 (US 98) COASTAL HWY FROM CR 372 SURF RD TO S OF TOWER RD	\$0	\$4,973,940	\$0	\$0	\$0	\$0	\$0	\$0	\$0	\$0	\$4,973,940	\$4,973,940	\$0	\$0	\$4,973,940
IND	3	4399263	Wakulla	SR 30 (US 98) COASTAL HWY FROM S OF TOWER ROAD TO SR 61 (US 319)	\$0	\$850,200	\$0	\$8,974,514	\$0	\$0	\$0	\$0	\$0	\$850,200	\$8,974,514	\$8,974,514	\$850,200	\$0	\$9,824,714
IND	4	4394042	Palm Beach	SR-5/US-1/BROADWAY AVE FROM 25TH ST TO 42ND ST	\$150,000	\$0	\$0	\$0	\$2,184,000	\$0	\$0	\$150,000	\$0	\$0	\$2,184,000	\$2,334,000	\$0	\$0	\$2,334,000
IND	4	4399971	St. Lucie	INDIAN HILLS RECREATION AREA SOUTH OF SAVANNAH RD. TO INDIAN HILLS DR.	\$408,434	\$0	\$0	\$0	\$0	\$0	\$0	\$0	\$0	\$0	\$408,434	\$408,434	\$0	\$0	\$408,434
IND	4	4399991	St. Lucie	SAVANNAS PRESERVE STATE PARK GAP WALTON RD.TO SAVANNAS RECREATION AREA	\$750,000	\$75,000	\$6,440,000	\$0	\$0	\$0	\$0	\$750,000	\$75,000	\$0	\$6,440,000	\$7,265,000	\$0	\$0	\$7,265,000
IND	4	4400321	St. Lucie	FEC OVERPASS FROM SAVANNAS RECREATION AREA TO SOUTH OF SAVANNAH RD.	\$0	\$325,885	\$90,000	\$0	\$0	\$0	\$0	\$325,885	\$90,000	\$0	\$0	\$415,885	\$0	\$0	\$415,885
IND	4	4400332	St. Lucie	HISTORIC DOWNTOWN FT. PIERCE RETROFIT GEORGIA AVE TO A1A/N CAUSEWAY DR	\$300,000	\$0	\$0	\$0	\$0	\$0	\$0	\$300,000	\$0	\$0	\$0	\$300,000	\$0	\$0	\$300,000
IND	4	4400342	St. Lucie	HISTORIC HIGHWAYMAN TRAIL GAP FROM INDIAN HILLS DR. TO GEORGIA AVE.	\$100,000	\$0	\$0	\$0	\$0	\$0	\$0	\$100,000	\$0	\$0	\$0	\$100,000	\$0	\$0	\$100,000
IND	6	4166604	Miami-Dade	LUDLAM TRAIL SEGMENT A PHASE II FROM SW 50 TERRACE TO SW 64 TERRACE	\$0	\$0	\$8,000,000	\$0	\$0	\$0	\$0	\$0	\$0	\$0	\$8,000,000	\$8,000,000	\$0	\$0	\$8,000,000
IND	6	4355012	Miami-Dade	UNDERLINE SEGMENT A FROM SW 13 STREET TO SW 19 AVENUE	\$8,000,000	\$0	\$0	\$0	\$0	\$0	\$0	\$0	\$0	\$0	\$8,000,000	\$3,000,000	\$5,000,000	\$0	\$8,000,000
IND	6	4398991	Miami-Dade	BISCAYNE EVERGLADES GREENWAY FROM EAST MOWRY DRIVE TO SW 137 AVENUE	\$1,843,910	\$0	\$0	\$0	\$0	\$0	\$0	\$0	\$0	\$0	\$1,843,910	\$1,843,910	\$0	\$0	\$1,843,910
IND	6	4403031	Miami-Dade	ATLANTIC GREENWAY TRAIL FROM SOUTH POINTE PARK TO 87 TERRACE	\$1,000,000	\$0	\$0	\$0	\$0	\$0	\$0	\$0	\$0	\$0	\$1,000,000	\$1,000,000	\$0	\$0	\$1,000,000
IND	7	4373491	Citrus	WITHLACOOCHEE-DUNNELLON TRAIL CONNECTOR FM N END WITHLA. TO S END DUNN	\$5,944,402	\$0	\$0	\$0	\$0	\$0	\$0	\$0	\$0	\$0	\$5,944,402	\$3,178,428	\$2,765,974	\$0	\$5,944,402
IND	7	4374981	Pinellas	SR 60(CCAMPBELL) PEDESTRIAN OVERPASS FM CCAMPBELL TRL TO BAYSHORE TRL	\$1,127,233	\$0	\$0	\$0	\$6,334,660	\$0	\$0	\$1,127,233	\$0	\$0	\$6,334,660	\$1,127,233	\$6,334,660	\$0	\$7,461,893
				ANNUAL T	OTALS \$28,098,164	\$9,446,389	\$16,530,000	\$8,974,514	\$16,018,660	\$0	\$350,000	\$5,951,258	\$165,000	\$850,200	\$71,751,269	\$64,116,893	\$14,950,834	\$0	\$79,067,727

LEGEND		NOTES
Adopted Work Program	FS= Feasibility Study; Phase Group - 1 and Phase Type - all but 1 and 9; PDE= Project Development Environmental; Phase Group - 2 and Phase Type - all but 1 and 9;	<ul> <li>(1) Tiers: C2C - Coast to Coast; SJR2C - St. Johns River - to - Sea Loop;</li> <li>(2) Project costs are subject to change;</li> </ul>
FY 2018/2019 thru 2022/2023 As of 7/1/2018	PE= Preliminary Engineering; Phase Group - 3; Phase Type - all but 1 and 9; ENV= Environmental/Mitigation: Phase Group - C; Phase Type - all but 1 and 9; ROW= Right-of-Way; Phase Group - 4 and all Phase Type - all but 1 and 9; CON + CEI= Construction and Support (may include Grants); Phase Group - 5, 6 and Phase Type - all but 1 and 9.	<ul> <li>(3) In the IND category, an allocation to one project phase is not a guarant</li> <li>(4) SUN Trail allocations have "TLWR" as the fund code;</li> <li>(5) "Other State, Federal funds" are non-TLWR funds administered by FD0</li> <li>(6) "Local funds" are programmed when a portion of the project is being pr another state agency, etc.</li> </ul>

State of Florida Department of Transportation

### Projects




oop; IND - Individual;

arantee of commitment to allocations for future phases;

FDOT;

ng provided by a non-FDOT source; may include funds from a city, county,



	Strategic 1	Develop	MENT	SUNTRAL
Shared-		nmoto Progra	rized (Sl Im	JN)
	Stat	ewide		
State	of Florida Depa Systems Impl			
Ado	pted W	ork P	rogram	
	FY 2018/2019 as of	through 2 July 1, 201	•	
– LEGEND				
Project Pha	se			
Feasi	bility Study			
Proje	ct Developme	nt & Enviro	onment	
Preli	ninary Engine	ering		
Righ	t of Way			
Cons	truction + CEI			
	o-mile Buffer o o-mile Buffer o		Coast River - to - Sea	Loop
	Item #	H ST FROM 350	Tag for Regional	
Desc Phase, Dolla	ription Amount	2,767 18	Coast to Coast (C20 Project	;)
and Fisca	I Year CON \$	103,320 18 T	Tag for Regional	
Desc	ription ST	2,767 18	St. Johns River - to Project	· Sea Loop
Phase, Dolla and Fisca	I Year CON 5	103,320 18 T		
Desc	ription	H ST FROM 350 DUTH OF 2ND ST TO 2	Tag for Individual Project	
Phase, Dolla and Fisca	CON S	2,767 18 103,320 18 T	T = TLWR Funds O = Other Funds	
- NOTES -			L = Local Funds	
<ul> <li>(1) In the individual tra commitment to allo</li> <li>(2) Project costs are si</li> </ul>	cations for future ph		oject phase is not a g	juarantee of
<ul><li>(3) Projects are color of</li><li>(4) Project phases with</li></ul>	oded by the last fu		Adopted Work Progra	am are
not depicted. (5) As illustrated, the S Trails System Prior				enways and
Source: Florida Department of				
-Systems Implement	ation Office			
SUN Trail N			Water	
— Highways			++- Railroads	
Planned SIS	roads		County Bou	Indaries
	50 25	0		50
		Miles	3	<b>—</b>
S Document Path: \\COdata\shares\CO\\SD\C	TPP\Planning\SIS\ProjRecurring\Sun1			inds_Statewide.mxd



Dist	rict 1														Adop	oted Wo	rk Prog	gram
TIER	FM#	COUNTY				ISCAL YEAR					TOTAL COS	T BY PHASE			TOTAL SUN TRAIL	OTHER STATE, FEDERAL	TOTAL LOCAL	GRAND TOTAL
NAME	ITEMSEG	NAME	FACILITY	2019	2020	2021	2022	2023	FS	PDE	PE	ENV	ROW	CON	FUNDS	FUNDS	FUNDS	
IND	4402341	Charlotte	NORTH ALLIGATOR CREEK PEDESTRIAN BRIDGE	\$782,000	\$0	\$0	\$0	\$0	\$0	\$0	\$0	\$0	\$0	\$782,000	\$782,000	\$0	\$0	\$782,000
IND	4402361	Lee	VAN BUREN/EL DORADO/KISMET PKWY FROM BURNT STORE RD TO NELSON RD	\$3,632,934	\$0	\$0	\$0	\$0	\$0	\$0	\$0	\$0	\$0	\$3,632,934	\$3,632,934	\$0	\$0	\$3,632,934
IND	4403411	Lee	JOHN YARBOROUGH LINEAR PARK	\$327,140	\$0	\$0	\$0	\$0	\$0	\$0	\$327,140	\$0	\$0	\$0	\$327,140	\$0	\$0	\$327,140
IND	4405801	Manatee	WILLOW ELLENTON FROM US 301 TO I-75	\$511,111	\$0	\$0	\$0	\$0	\$0	\$0	\$0	\$0	\$0	\$511,111	\$511,111	\$0	\$0	\$511,111
IND	4406031	Polk	FORT FRASER TRAIL EX FROM SR 540(WINTER LAKE RD) TO SR 659(COMBEE RD)	\$0	\$0	\$2,000,000	\$0	\$0	\$0	\$0	\$0	\$0	\$0	\$2,000,000	\$2,000,000	\$0	\$0	\$2,000,000
IND	4404481	Sarasota	LEGACY TRAIL EXT PHASE I FROM CULVER HOUSE NATURE PARK TO PROCTOR RD	\$0	\$0	\$0	\$0	\$7,500,000	\$0	\$0	\$0	\$0	\$0	\$7,500,000	\$7,500,000	\$0	\$0	\$7,500,000
			~	ANNUAL TOTALS \$5,253,185	\$0	\$2,000,000	\$0	\$7,500,000	\$0	\$0	\$327,140	\$0	\$0	\$14,426,045	\$14,753,185	\$0	\$0 \$	\$14,753,185

FGEND

Adopted Work Program

FY 2018/2019 thru 2022/2023 As of 7/1/2018

FS= Feasibility Study; Phase Group - 1 and Phase Type - all but 1 and 9;

PDE= Project Development Environmental; Phase Group - 2 and Phase Type - all but 1 and 9; PE= Preliminary Engineering; Phase Group - 3; Phase Type - all but 1 and 9;

ENV= Environmental/Mitigation: Phase Group - C; Phase Type - all but 1 and 9;

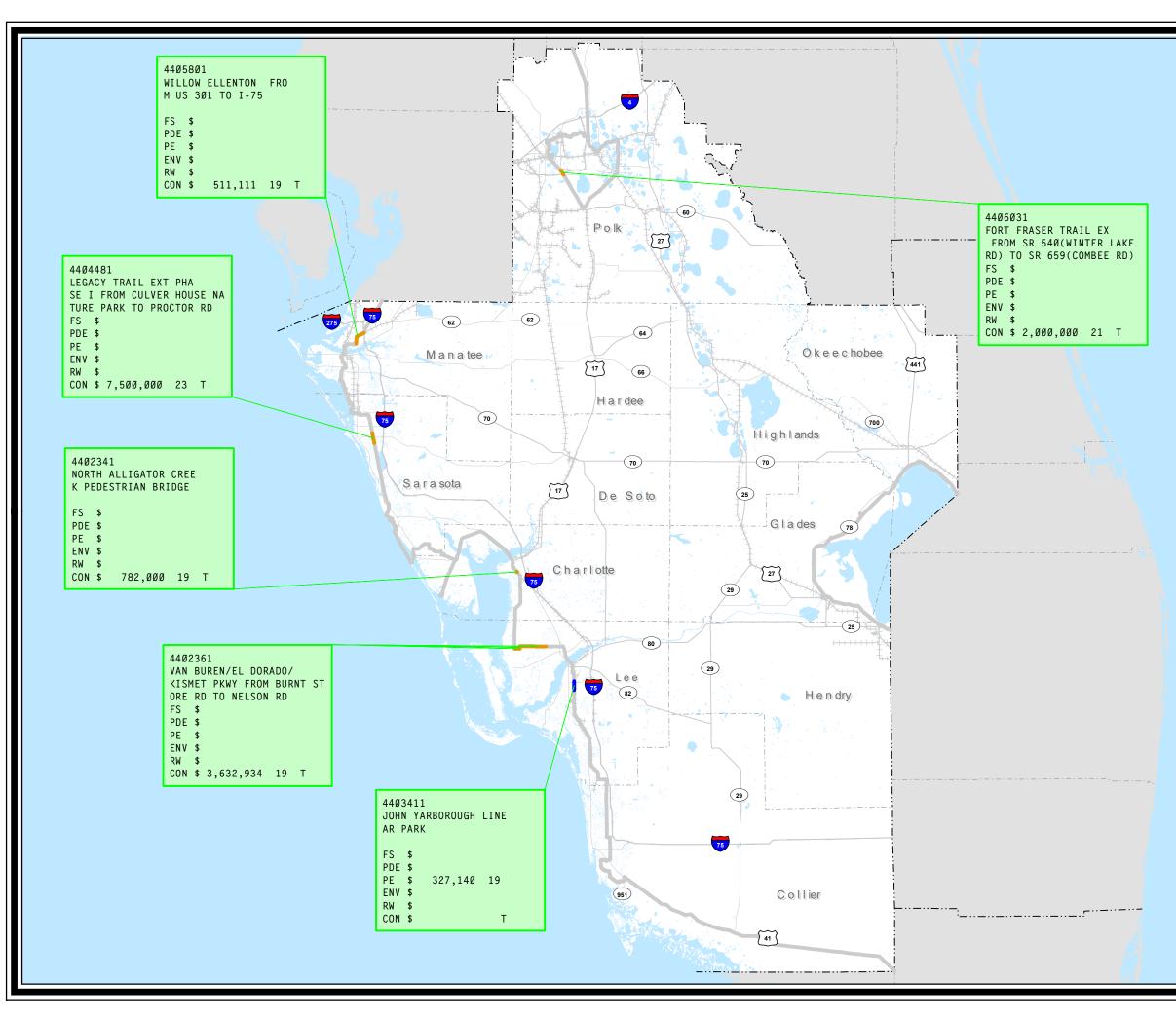
ROW= Right-of-Way; Phase Group - 4 and all Phase Type - all but 1 and 9; CON + CEI= Construction and Support (may include Grants); Phase Group - 5, 6 and Phase Type - all but 1 and 9. NOTES

- (1) Tiers: C2C Coast to Coast; SJR2C St. Johns River to Sea Loop; IND Individual; (2) Project costs are subject to change;
- (3) In the IND category, an allocation to one project phase is not a guarantee of commitment to allocations for future phases;
- (4) SUN Trail allocations have "TLWR" as the fund code;
- (5) "Other State, Federal funds" are non-TLWR funds administered by FDOT;
- another state agency, etc.

State of Florida Department of Transportation

## Projects





	Strategic Dev	VELOPMEN	JT SUNTRAL
Shared-	Use Nonn Trail Pro		• •
	Distric	:t 1	
State	of Florida Departm Systems Impleme		
Ad	opted Wo	ork Pr	ogram
	(FY 2018/2019 thr as of July	-	/2023)
- LEGEND			
Project Pha	se		
Feasi	bility Study		
Proje	ct Development &	Environmo	ent
Preli	ninary Engineerin	g	
Righ	t of Way		
Cons	truction + CEI		
	o-mile Buffer of C o-mile Buffer of St		
	Item # 4398711 N BEACH ST FRO FEET SOUTH OF		for Regional ast to Coast (C2C)
Phase, Dolla		Pro	ject
and Fisca	Item # 4398711 N BEACH ST FRO FEET SOUTH OF ND ST		for Regional Johns River - to - Sea Loop
Phase, Dolla	ription PE \$ 2,767 18 r Amount Con \$ 103,320 1		ject
and Fisca	I Year Item # 4398711 N BEACH ST FRC FEET SOUTH OF ND ST		for Individual ject
Phase, Dolla and Fisca	PE \$ 2,767 18	0	= TLWR Funds = Other Funds
- NOTES -		L	= Local Funds
commitment to allo (2) Project costs are s (3) Projects are color of (4) Project phases with not depicted.	cations for future phases ubject to change. coded by the last funded in funds committed under	phase. the past Adopt	phase is not a guarantee of ed Work Program are ted Florida Greenways and
Source: Florida Department of -Systems Implement	ation Office	of December	31, 2017.
Existing Condition			Water
— Highways		++-	Railroads
Planned SIS	roads		County Boundaries
Ň	20 10	0	20
W KE		Miles	
S Document Path: \\COdata\shares\CO\ISD	OTPP\Planning\SIS\ProjRecurring\SunTrails\GIS	Mapping/WorkProgram Vidopte	d'2018MMD/SUNTrailWPA_d1.mxd



Dis	trict 2														Adop	ted Wo	ork Pro	gram
TIER	FM #	COUNTY				ISCAL YEAR					TOTAL COST	BY PHASE			TOTAL SUN TRAIL	OTHER STATE, FEDERAL	TOTAL LOCAL	GRAND TOTAL
NAME	ITEMSEG	NAME	FACILITY	2019	2020	2021	2022	2023	FS	PDE	PE	ENV	ROW	CON	FUNDS	FUNDS	FUNDS	
IND	4399341	Alachua	SR24(ARCHER ROAD) FROM: SW 75TH TERRACE TO: SW 41ST BLVD	\$0	\$1,811,213	\$0	\$0	\$0	\$0	\$0	\$0	\$0	\$0	\$1,811,213	\$1,811,213	\$0	\$0	\$1,811,213
IND	2115221	Bradford	PALATKA TO LAKE BUTLER TRAIL FROM HAMPTON TO CR227	\$900,000	\$0	\$0	\$0	\$0	\$0	\$0	\$900,000	\$0	\$0	\$0	\$900,000	\$0	\$0	\$900,000
IND	4342761	Bradford	PALATKA TO LAKE BUTLER TRAIL FR CR 235 TO CR 237	\$875,000	\$0	\$0	\$0	\$0	\$0	\$0	\$875,000	\$0	\$0	\$0	\$875,000	\$0	\$0	\$875,000
IND	4342771	Bradford	PALATKA TO LAKE BUTLER TRAIL FROM: CR225(SW 101 AVE) TO: CR235	\$596,000	\$0	\$0	\$0	\$0	\$0	\$0	\$596,000	\$0	\$0	\$0	\$596,000	\$0	\$0	\$596,000
IND	4342781	Bradford	PALATKA TO LAKE BUTLER TRAIL FROM CR227 TO CR225	\$500,000	\$0	\$0	\$0	\$0	\$0	\$0	\$500,000	\$0	\$0	\$0	\$500,000	\$0	\$0	\$500,000
IND	4356191	Duval	SRA1A TIMUCUAN TRAIL FROM:BIG TALBOT ISLAND TO: LITTLE TALBOT ISLAND	\$0	\$1,410,151	\$0	\$0	\$0	\$0	\$0	\$0	\$0	\$0	\$1,410,151	\$1,410,151	\$0	\$0	\$1,410,151
IND	4403251	Gilchrist	NATURE COAST TRAIL FROM: TRENTON DEPOT TO: ALACHUA COUNTY LINE	\$350,000	\$0	\$0	\$0	\$0	\$0	\$350,000	\$0	\$0	\$0	\$0	\$350,000	\$0	\$0	\$350,000
			ANNUAL TOT	LS \$3,221,000	\$3,221,364	\$0	\$0	\$0	\$0	\$350,000	\$2,871,000	\$0	\$0	\$3,221,364	\$6,442,364	\$0	\$0	\$6,442,364

FGEND

Adopted Work Program

FY 2018/2019 thru 2022/2023 As of 7/1/2018

FS= Feasibility Study; Phase Group - 1 and Phase Type - all but 1 and 9;

PDE= Project Development Environmental; Phase Group - 2 and Phase Type - all but 1 and 9; PE= Preliminary Engineering; Phase Group - 3; Phase Type - all but 1 and 9; ENV= Environmental/Mitigation: Phase Group - C; Phase Type - all but 1 and 9;

ROW= Right-of-Way; Phase Group - 4 and all Phase Type - all but 1 and 9;

CON + CEI= Construction and Support (may include Grants); Phase Group - 5, 6 and Phase Type - all but 1 and 9.

### NOTES

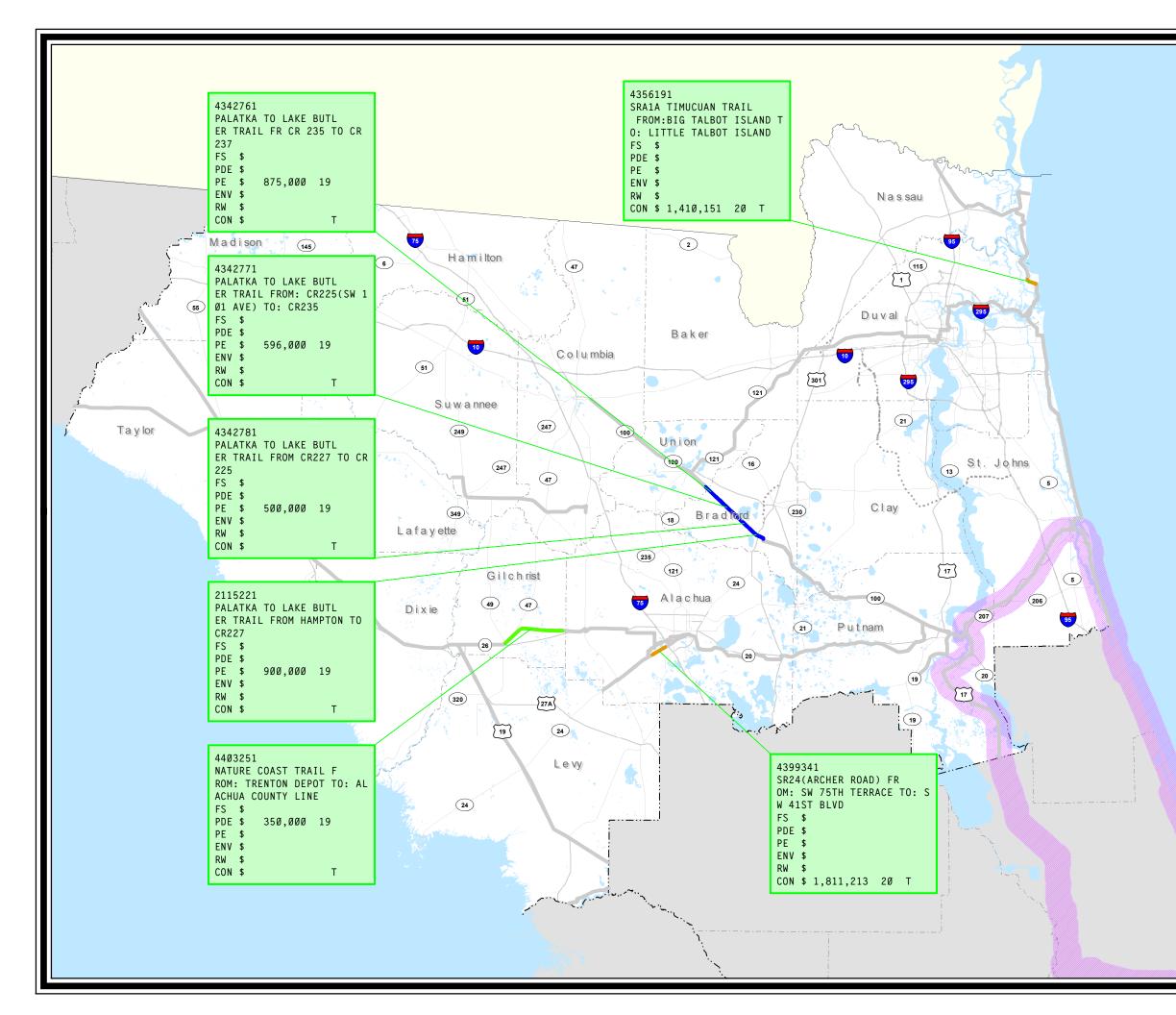
- (1) Tiers: C2C Coast to Coast; SJR2C St. Johns River to Sea Loop; IND Individual; (2) Project costs are subject to change;
- (4) SUN Trail allocations have "TLWR" as the fund code; (5) "Other State, Federal funds" are non-TLWR funds administered by FDOT;
- another state agency, etc.

State of Florida Department of Transportation

## Projects



(3) In the IND category, an allocation to one project phase is not a guarantee of commitment to allocations for future phases;



Shared-Use Nor Trail F	DEVELOPMENT
	rict 2
	mentation Office
- (FY 2018/2019	through 2022/2023) luly 1, 2018
– LEGEND –	
Project Phase	
Feasibility Study	
Project Developmen	t & Environment
Preliminary Engined	pring
Right of Way	
Construction + CEI	
Two-mile Buffer of	f Coast To Coast
Two-mile Buffer of	f St. Johns River - to - Sea Loop
Item # 498711 N BEAC Description Phase, Dollar Amount and Fiscal Year	TROW 350 TH OF 2NOST TO 2 The rate of the
Item # NBAC PEErsc Description PE \$ 2	ST FROM 350 ITH OF 2ND ST TO 2 St. Johns River - to - Sea Loop Project NST 18 NJ 2020 18 T
Description FEET SC ND ST	st FROM 300 линог 2ND ST TO 2 Project
Phase, Dollar Amount and Fiscal Year NOTES	T = TLWR Funds O = Other Funds L = Local Funds
<ol> <li>In the individual trail category, an alloc commitment to allocations for future ph (2) Project costs are subject to change.</li> <li>Projects are color coded by the last fur (4) Project phases with funds committed un not depicted.</li> <li>As illustrated, the SUN Trail network is Trails System Priority Land Trail Network Source:</li> <li>Florida Department of Transportation -Systems Implementation Office</li> </ol>	ded phase. nder the past Adopted Work Program are aligned to the adopted Florida Greenways and
SUN Trail Network	Water
- Highways	+++ Railroads
Planned SIS roads	County Boundaries
	5 0 10 Miles
S Document Path: \\COdata\shares\CO\ISD\OTPP\Planning\SISProjRecurring\Sun	

Dis	trict 3														Adop	ted Wo	rk Pro	gram
TIER	FM #	COUNTY			F	ISCAL YEA	R			т	OTAL COST	T BY PHASE			TOTAL SUN TRAIL	OTHER STATE, FEDERAL	TOTAL LOCAL	GRAND TOTAL
NAME	ITEMSEG	NAME	FACILITY	2019	2020	2021	2022	2023	FS	PDE	PE	ENV	ROW	CON	FUNDS	FUNDS	FUNDS	
IND	4399262	Wakulla	SR 30 (US 98) COASTAL HWY FROM CR 372 SURF RD TO S OF TOWER RD	\$0	\$4,973,940	\$0	\$0	\$0	\$0	\$0	\$0	\$0	\$0	\$4,973,940	\$4,973,940	\$0	\$0	\$4,973,940
IND	4399263	Wakulla	SR 30 (US 98) COASTAL HWY FROM S OF TOWER ROAD TO SR 61 (US 319)	\$0	\$850,200	\$0	\$8,974,514	\$0	\$0	\$0	\$0	\$0	\$850,200	\$8,974,514	\$8,974,514	\$850,200	\$0	\$9,824,714
			ANNUAL TOTALS	\$0	\$5,824,140	\$0	\$8,974,514	\$0	\$0	\$0	\$0	\$0	\$850,200	\$13,948,454	\$13,948,454	\$850,200	\$0	\$14,798,654

FGEND

Adopted Work Program

FY 2018/2019 thru 2022/2023 As of 7/1/2018

FS= Feasibility Study; Phase Group - 1 and Phase Type - all but 1 and 9;

PDE= Project Development Environmental; Phase Group - 2 and Phase Type - all but 1 and 9; PE= Preliminary Engineering; Phase Group - 3; Phase Type - all but 1 and 9; ENV= Environmental/Mitigation: Phase Group - C; Phase Type - all but 1 and 9;

ROW= Right-of-Way; Phase Group - 4 and all Phase Type - all but 1 and 9;

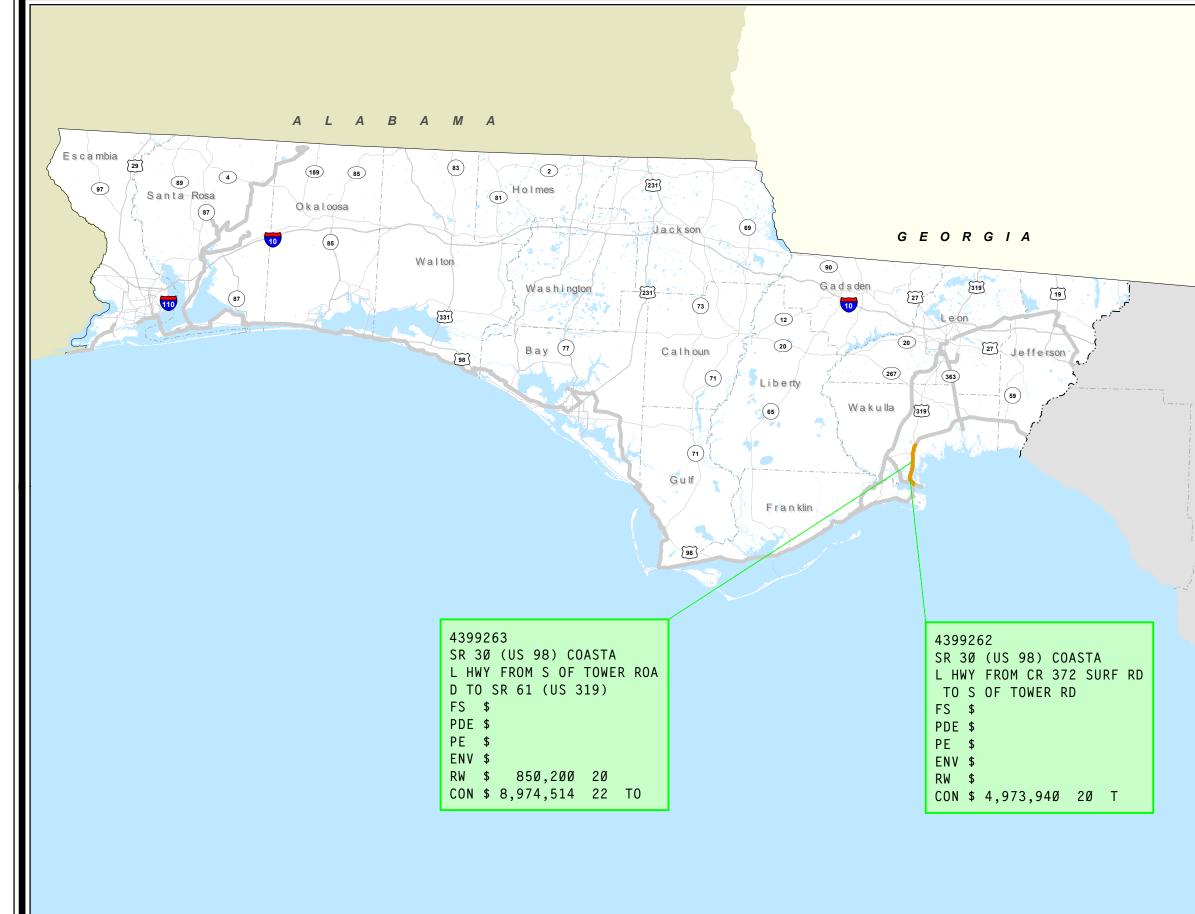
CON + CEI= Construction and Support (may include Grants); Phase Group - 5, 6 and Phase Type - all but 1 and 9.

### NOTES

- (1) Tiers: C2C Coast to Coast; SJR2C St. Johns River to Sea Loop; IND Individual; (2) Project costs are subject to change;
- (3) In the IND category, an allocation to one project phase is not a guarantee of commitment to allocations for future phases;
- (4) SUN Trail allocations have "TLWR" as the fund code;
- (5) "Other State, Federal funds" are non-TLWR funds administered by FDOT;
- another state agency, etc.

### Projects





Shared-Use Nonmotorized (SUN) Trail Program District 3 State of Florida Department of Transportation Systems Implementation Office Adopted Work Program (FY 2018/2019 through 2022/2023) as of July 1, 2018 LEGEND Project Phase Feasibility Study Project Development & Environment Preliminary Engineering Right of Way Construction + CEI Construction + CEI Two-mile Buffer of Coast To Coast Two-mile Buffer of St. Johns River - to - Sea Loop Mark Environment Preliminary Engineering Right of Way Construction + CEI Two-mile Buffer of St. Johns River - to - Sea Loop Mark Environment Preliminary Engineering Right of Way Construction + CEI Mark Environment Free St. Johns River - to - Sea Loop Mark Environment Right Of Way Tag for Regional St. Johns River - to - Sea Loop Project Mark Environment Mark Environment Mark Environment Right Of Way Construction + CEI Mark Environment Mark Environmen
State of Florida Department of Transportation Systems Implementation Office         Adopted Work Program         (FY 2018/2019 through 2022/2023) as of July 1, 2018         LEGEND         Project Phase         Feasibility Study         Project Development & Environment         Preliminary Engineering         Right of Way         Construction + CEI         Image: Constructi
Systems Implementation Office         Adopted Work Program         (FY 2018/2019 through 2022/2023) as of July 1, 2018         LEGEND         Project Phase         Feasibility Study         Project Development & Environment         Preliminary Engineering         Right of Way         Construction + CEI         Image: Solution of the set of
(FY 2018/2019 through 2022/2023) as of July 1, 2018 Project Phase Feasibility Study Project Development & Environment Preliminary Engineering Right of Way Construction + CEI Wo-mile Buffer of Coast To Coast Two-mile Buffer of St. Johns River - to - Sea Loop Memory Engineering Right of Way Construction + CEI Two-mile Buffer of St. Johns River - to - Sea Loop Memory Engineering Tag for Regional Coast to Coast Coast to Coast Tag for Regional St. Johns River - to - Sea Loop Phase, Dolar Amount and Fiscal Year Net Town and Fiscal Year Net Town and Fiscal Year Net Town and Fiscal Year Net Town and Fiscal Year Tag for Individual Phase, Dolar Amount Tag for Individual Phase, Dolar Amount Ter Summer 2007 Net Town and Fiscal Year Ter JUWR Funds Ter TUWR Funds
as of July 1, 2018         LEGEND         Project Phase         Feasibility Study         Project Phase         Project Development & Environment         Project Development & Environment         Preliminary Engineering         Right of Way       Construction + CEI         Two-mile Buffer of Coast To Coast         Two-mile Buffer of St. Johns River - to - Sea Loop         Item #
Project Phase         Feasibility Study         Project Development & Environment         Preliminary Engineering         Right of Way         Construction + CEI         Image: Constreconstruction         Image: C
Feasibility Study Project Development & Environment Preliminary Engineering Right of Way Construction + CEI Two-mile Buffer of Coast To Coast Two-mile Buffer of St. Johns River - to - Sea Loop
Project Development & Environment Preliminary Engineering Right of Way Construction + CEI Two-mile Buffer of Coast To Coast Two-mile Buffer of St. Johns River - to - Sea Loop Two-mile Buffer of St. Johns River - to - Sea Loop Terrouser Description Phase, Dollar Amount and Fiscal Year Phase, Dollar Amount Phase, Dollar Amount Terrouse Tag for Regional St. Johns River - to - Sea Loop Project Tag for Individual Project Tag for Individual Phase, Dollar Amount Tag for Individual Phase, Dollar Amount Tag for Individual Phase Phase
Preliminary Engineering Right of Way Construction + CEI Two-mile Buffer of Coast To Coast Two-mile Buffer of St. Johns River - to - Sea Loop Item # Use and Strom 300 Trop Phase, Dollar Amount Description Phase, Dollar Amount and Fiscal Year Phase, Dollar Amount Description Phase, Dollar Amount Tem # Use and Strom 300 Trop Phase, Dollar Amount Tem # Use and Strom 300 Trop Phase, Dollar Amount Tem # Use and Strom 300 Trop Phase, Dollar Amount Tem # Use and Strom 300 Trop Tem 30 Trop 300 Trop Tem 30 Trop 300 Trop Tem 30 Trop 300 Trop Tem 30 Trop 300 Trop Tem 40 Trop 300 Trop 300 Trop 300 Trop Tem 40 Trop 300 Trop 30
Right of Way Construction + CEI Two-mile Buffer of Coast To Coast Two-mile Buffer of St. Johns River - to - Sea Loop Item #
Construction + CEI Two-mile Buffer of Coast To Coast Two-mile Buffer of St. Johns River - to - Sea Loop Two-mile Buffer of St. Johns River - to - Sea Loop Tersource and resource Phase, Dollar Amount Description Phase, Dollar Amount and Fiscal Year Phase, Dollar Amount Description Phase, Dollar Amount Tersource and resource Phase, Dollar Amount Tersource and resource Phase, Dollar Amount Tersource and resource Phase, Dollar Amount Tersource and resource Tersource and resource Tag for Regional St. Johns River - to - Sea Loop Project Tag for Individual Phase, Dollar Amount Tersource and resource Tag for Individual Phase, Dollar Amount Tersource and resource Tag for Individual Project Tag for Individual
Two-mile Buffer of Coast To Coast Two-mile Buffer of St. Johns River - to - Sea Loop Tag for Regional Coast to Coast (C2C) Phase, Dollar Amount Description Phase, Dollar Amount Description Tag for Regional St. Johns River - to - Sea Loop Project Tag for Individual Project Tag for Individual Project Tag for Individual Project Tag for Individual Project T = TLWR Funds
Two-mile Buffer of St. Johns River - to - Sea Loop
Tag for Regional Coast to Coast (C2C) Project Tag for Regional Coast to Coast (C2C) Project Tag for Regional Coast to Coast (C2C) Project Tag for Regional St. Johns River - to - Sea Loop Project Tag for Regional St. Johns River - to - Sea Loop Project Tag for Regional St. Johns River - to - Sea Loop Project Tag for Individual Project Tag for Individual
Description       Person of the set o
Coast to Coast (C2C) Project Phase, Dolar Amount and Fiscal Year Description Phase, Dolar Amount and Fiscal Year Description Phase, Dolar Amount and Fiscal Year Phase, Dolar Amount Description Phase, Dolar Amount and Fiscal Year Phase, Dolar Amount Description Phase, Dolar Amount Description Phase Phas
Tag for Regional Tag for Regional Tag for Regional St. Johns River - to - Sea Loop Project Phase, Dollar Amount and Fiscal Year Phase, Dollar Amount Description Phase, Dollar Amount Description Phase, Dollar Amount Description Tag for Individual Project Tag for Regional St. Johns River - to - Sea Loop Project Tag for Individual Project Tag for Individual Project Tag for Individual Project T = TLWR Funds
Description     Person of the sub of the
Phase, Dollar Amount and Fiscal Year ltem # Phase, Dollar Amount Description Phase, Dollar Amount and Fiscal Year Phase, Dollar Amount constitution Phase, Dollar Amount and Fiscal Year Phase, Dollar Amount and Fiscal Year Phase, Dollar Amount constitution Phase, Constitution Phase, Constitution Phas
Description Phase, Dollar Amount and Files Of the State
Phase, Dollar Amount and Fiscal Year T = TLWR Funds
O = Other Funds L = Local Funds
<ol> <li>In the individual trail category, an allocation to one project phase is not a guarantee commitment to allocations for future phases.</li> <li>Project costs are subject to change.</li> <li>Projects are color coded by the last funded phase.</li> <li>Project phases with funds committed under the past Adopted Work Program are not depicted.</li> <li>As illustrated, the SUN Trail network is aligned to the adopted Florida Greenways an Trails System Priority Land Trail Network as of December 31, 2017.</li> </ol>
Source: Florida Department of Transportation
-Systems Implementation Office Existing Conditions
SUN Trail Network Water
── Highways ++ Railroads
County Boundaries
Miles



Dist	rict 4														Adop	ted Wo	ork Prog	ram
TIER	FM #	COUNTY				FISCAL YEAR					TOTAL COS	T BY PHASE			TOTAL SUN TRAIL	OTHER STATE, FEDERAL	LOCAL	GRAND TOTAL
NAME	ITEMSEG	NAME	FACILITY	2019	2020	2021	2022	2023	FS	PDE	PE	ENV	ROW	CON	FUNDS	FUNDS	FUNDS	
IND	4394042	Palm Beach	SR-5/US-1/BROADWAY AVE FROM 25TH ST TO 42ND ST	\$150,000	\$0	\$0	\$0	\$2,184,000	\$0	\$0	\$150,000	\$0	\$0	\$2,184,000	\$2,334,000	\$0	\$0 \$	\$2,334,000
IND	4399971	St. Lucie	INDIAN HILLS RECREATION AREA SOUTH OF SAVANNAH RD. TO INDIAN HILLS DR.	\$408,434	\$0	\$0	\$0	\$0	\$0	\$0	\$0	\$0	\$0	\$408,434	\$408,434	\$0	\$0	\$408,434
IND	4399991	St. Lucie	SAVANNAS PRESERVE STATE PARK GAP WALTON RD.TO SAVANNAS RECREATION AREA	\$750,000	\$75,000	\$6,440,000	\$0	\$0	\$0	\$0	\$750,000	\$75,000	\$0	\$6,440,000	\$7,265,000	\$0	\$0 \$	\$7,265,000
IND	4400321	St. Lucie	FEC OVERPASS FROM SAVANNAS RECREATION AREA TO SOUTH OF SAVANNAH RD.	\$0	\$325,885	\$90,000	\$0	\$0	\$0	\$0	\$325,885	\$90,000	\$0	\$0	\$415,885	\$0	\$0	\$415,885
IND	4400332	St. Lucie	HISTORIC DOWNTOWN FT. PIERCE RETROFIT GEORGIA AVE TO A1A/N CAUSEWAY DR	\$300,000	\$0	\$0	\$0	\$0	\$0	\$0	\$300,000	\$0	\$0	\$0	\$300,000	\$0	\$0	\$300,000
IND	4400342	St. Lucie	HISTORIC HIGHWAYMAN TRAIL GAP FROM INDIAN HILLS DR. TO GEORGIA AVE.	\$100,000	\$0	\$0	\$0	\$0	\$0	\$0	\$100,000	\$0	\$0	\$0	\$100,000	\$0	\$0	\$100,000
			ANNUAL TOT	ALS \$1,708,434	\$400,885	\$6,530,000	\$0	\$2,184,000	\$0	\$0	\$1,625,885	\$165,000	\$0	\$9,032,434	\$10,823,319	\$0	\$0 \$1	10,823,319

FGEND

Adopted Work Program

FY 2018/2019 thru 2022/2023 As of 7/1/2018

FS= Feasibility Study; Phase Group - 1 and Phase Type - all but 1 and 9;

PDE= Project Development Environmental; Phase Group - 2 and Phase Type - all but 1 and 9; PE= Preliminary Engineering; Phase Group - 3; Phase Type - all but 1 and 9; ENV= Environmental/Mitigation: Phase Group - C; Phase Type - all but 1 and 9;

ROW= Right-of-Way; Phase Group - 4 and all Phase Type - all but 1 and 9;

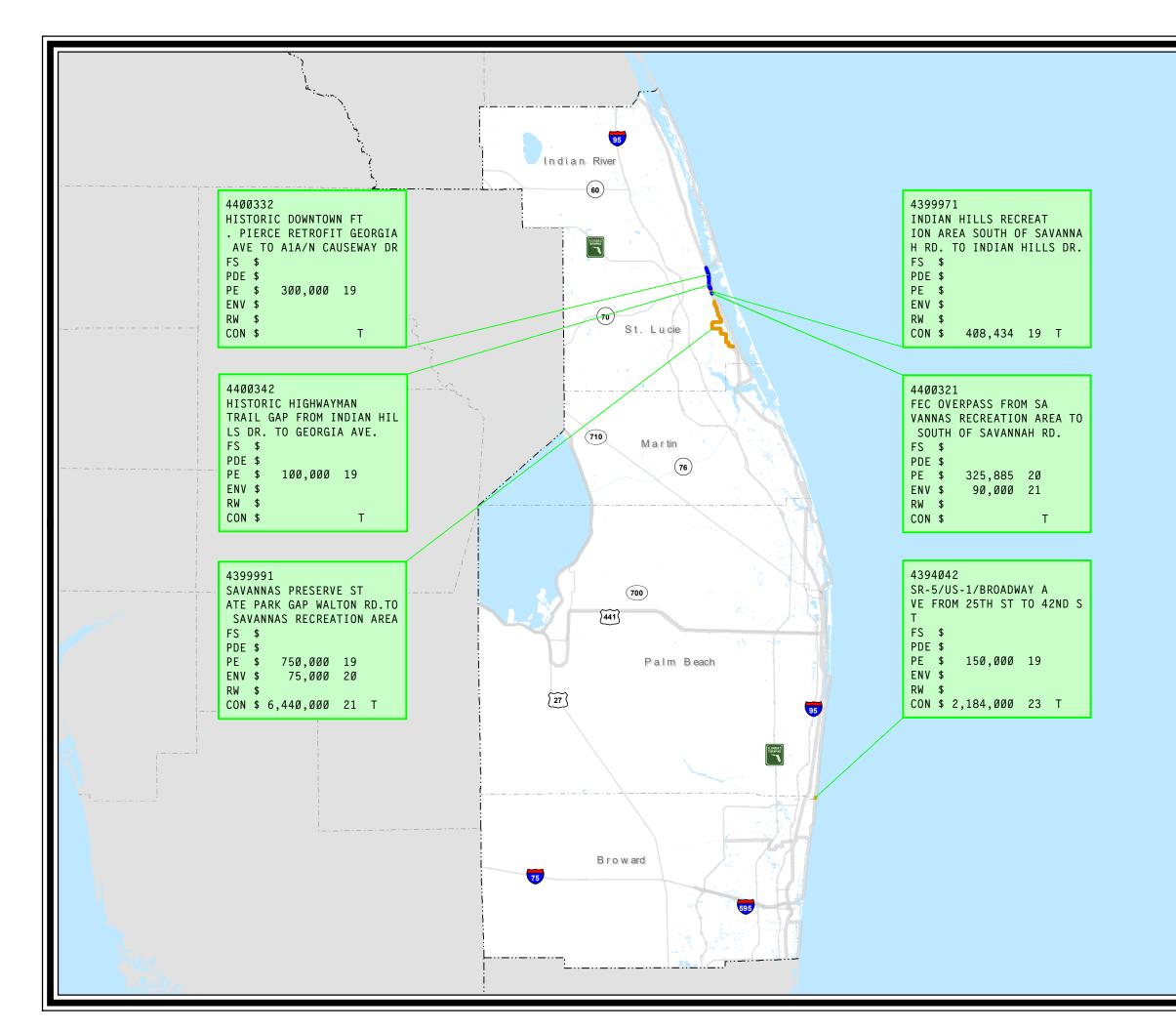
CON + CEI= Construction and Support (may include Grants); Phase Group - 5, 6 and Phase Type - all but 1 and 9.

### NOTES

- (1) Tiers: C2C Coast to Coast; SJR2C St. Johns River to Sea Loop; IND Individual; (2) Project costs are subject to change;
- (3) In the IND category, an allocation to one project phase is not a guarantee of commitment to allocations for future phases;
- (4) SUN Trail allocations have "TLWR" as the fund code;
- (5) "Other State, Federal funds" are non-TLWR funds administered by FDOT;
- another state agency, etc.

## Projects





FDOT STRATEGIC	Develop	MENT					
Shared-Use Nonmotorized (SUN) Trail Program							
Dist	trict 4						
State of Florida Dep Systems Imp							
Adopted \	Nork F	Program					
(FY 2018/2019 as of	9 through 2 July 1, 201						
– LEGEND –							
Project Phase							
Feasibility Study							
Project Developme	nt & Enviro	nment					
Preliminary Engine	eering						
Right of Way							
Construction + CE	Construction + CEI						
	Two-mile Buffer of Coast To Coast Two-mile Buffer of St. Johns River - to - Sea Loop						
FEET	1 CH ST FROM 350 SOUTH OF 2ND ST TO 2	Tag for Regional Coast to Coast (C2C)					
Phase Dollar Amount PE \$	2,767 18 103,320 18 T	Project					
FEET	1 CH ST FROM 350 SOUTH OF 2ND ST TO 2	Tag for Regional St. Johns River - to - Sea Loop					
Description	2,767 18 103,320 18 T	Project					
Item # 43987 N BEA	11 CH ST FROM 350 SOUTH OF 2ND ST TO 2	Tag for Individual Project					
	2,767 18 103,320 18 T	T = TLWR Funds					
- NOTES		<ul> <li>O = Other Funds</li> <li>L = Local Funds</li> </ul>					
NOTES         (1) In the individual trail category, an allocation to one project phase is not a guarantee of commitment to allocations for future phases.         (2) Project costs are subject to change.         (3) Projects are color coded by the last funded phase.         (4) Project phases with funds committed under the past Adopted Work Program are not depicted.         (5) As illustrated, the SUN Trail network is aligned to the adopted Florida Greenways and Trails System Priority Land Trail Network as of December 31, 2017.         Source:         Florida Department of Transportation         -Systems Implementation Office							
Existing Conditions							
SUN Trail Network		Water					
Highways     Planned SIS roads		++- Railroads County Boundaries					
S Document Path: \\COdata\shares/CO\\SD\OTPP\Planning\SIS\ProjRe							



Dist	rict 5														Adop	oted Wo	ork Pro	gram
TIER NAME	FM # ITEMSEG	COUNTY	FACILITY	FISCAL YEAR		FISCAL YEAR         TOTAL COST BY PHASE           2020         2021         2022         2023         FS         PDE         PE         ENV         ROW         CON			CON	TOTAL SUN TRAIL FUNDS	OTHER STATE, FEDERAL FUNDS	TOTAL LOCAL FUNDS	GRAND TOTAL					
C2C	4364331	Orange	ORANGE COUNTY GAP SEGMENT 2 FROM HIAWASSEE RD TO NORTH OF SR 414	\$230,000	\$575,000	\$675,000	\$440,000	\$6,202,333	\$0	\$0	\$0	\$0	\$2,197,052	\$5,925,281	\$2,197,052	\$5,925,281		\$8,122,333
SJR2C	4398731	Flagler	SR A1A FROM S 26TH ST TO N 9TH ST	\$0	\$0	\$2,500,000	\$0	\$0	\$0	\$0	\$2,500,000	\$0	\$0	\$0	\$2,500,000	\$0	\$0	\$2,500,000
SJR2C	4390393	Volusia	US 17/92 FROM BENSON JUNCTION RD TO W HIGHBANKS RD. W OF SULLIVAN PARK	\$2,225,000	\$0	\$0	\$0	\$0	\$0	\$0	\$0	\$0	\$0	\$2,225,000	\$2,225,000	\$0	\$0	\$2,225,000
SJR2C	4398621	Volusia	US 1 FROM KENNEDY PARKWAY TO DALE AVE	\$0	\$0	\$2,349,000	\$0	\$5,889,945	\$0	\$0	\$2,349,000	\$0	\$0	\$5,889,945	\$8,238,945	\$0	\$0	\$8,238,945
SJR2C	4398641	Volusia	ST JOHNS RIVER TO SEA LOOP MYRTLE AVE FROM 10TH ST TO SR 44/LYTLE AVE	\$0	\$375,000	\$0	\$315,000	\$75,574	\$0	\$0	\$0	\$0	\$765,574	\$0	\$765,574	\$0	\$0	\$765,574
SJR2C	4398651	Volusia	ST JOHNS RIVER TO SEA LOOP US 1 FROM SR 44/LYTLE AVE TO BEVILLE RD	\$3,500,000	\$0	\$0	\$0	\$0	\$0	\$0	\$3,500,000	\$0	\$0	\$0	\$3,500,000	\$0	\$0	\$3,500,000
SJR2C	4398701	Volusia	ST JOHNS RIVER TO SEA LOOP BALLOUGH BRIDGE	\$100,000	\$0	\$0	\$0	\$0	\$0	\$0	\$0	\$0	\$0	\$100,000	\$100,000	\$0	\$0	\$100,000
SJR2C	4398741	Volusia	ST JOHNS RIVER TO SEA LOOP FROM LAKE BERESFORD PARK TO GRAND AVE	\$0	\$2,143,988	\$0	\$0	\$8,156,025	\$0	\$0	\$2,143,988	\$0	\$0	\$8,156,025	\$10,300,013	\$0	\$0	\$10,300,013
SJR2C	4398751	Volusia	ST JOHNS RIVER TO SEA LOOP FROM GRAND AVE/BAXTER ST TO SR 15 (US 17)	\$400,000	\$4,500,000	\$0	\$0	\$0	\$0	\$0	\$0	\$0	\$400,000	\$4,500,000	\$4,900,000	\$0	\$0	\$4,900,000
SJR2C	4398761	Volusia	SR 15 (US 17) FROM SR 40 TO PUTNAM COUNTY LINE	\$0	\$0	\$2,835,000	\$0	\$0	\$0	\$0	\$2,835,000	\$0	\$0	\$0	\$2,835,000	\$0	\$0	\$2,835,000
			ANNUAL TOTALS	\$6,455,000	\$7,593,988	\$8,359,000	\$755,000	\$20,323,877	\$0	\$0	\$13,327,988	\$0	\$3,362,626	\$26,796,251	\$37,561,584	\$5,925,281	\$0	\$43,486,865

FGEND

Adopted Work Program

FY 2018/2019 thru 2022/2023 As of 7/1/2018

FS= Feasibility Study; Phase Group - 1 and Phase Type - all but 1 and 9;

PDE= Project Development Environmental; Phase Group - 2 and Phase Type - all but 1 and 9; PE= Preliminary Engineering; Phase Group - 3; Phase Type - all but 1 and 9; ENV= Environmental/Mitigation: Phase Group - C; Phase Type - all but 1 and 9;

ROW= Right-of-Way; Phase Group - 4 and all Phase Type - all but 1 and 9;

CON + CEI= Construction and Support (may include Grants); Phase Group - 5, 6 and Phase Type - all but 1 and 9.

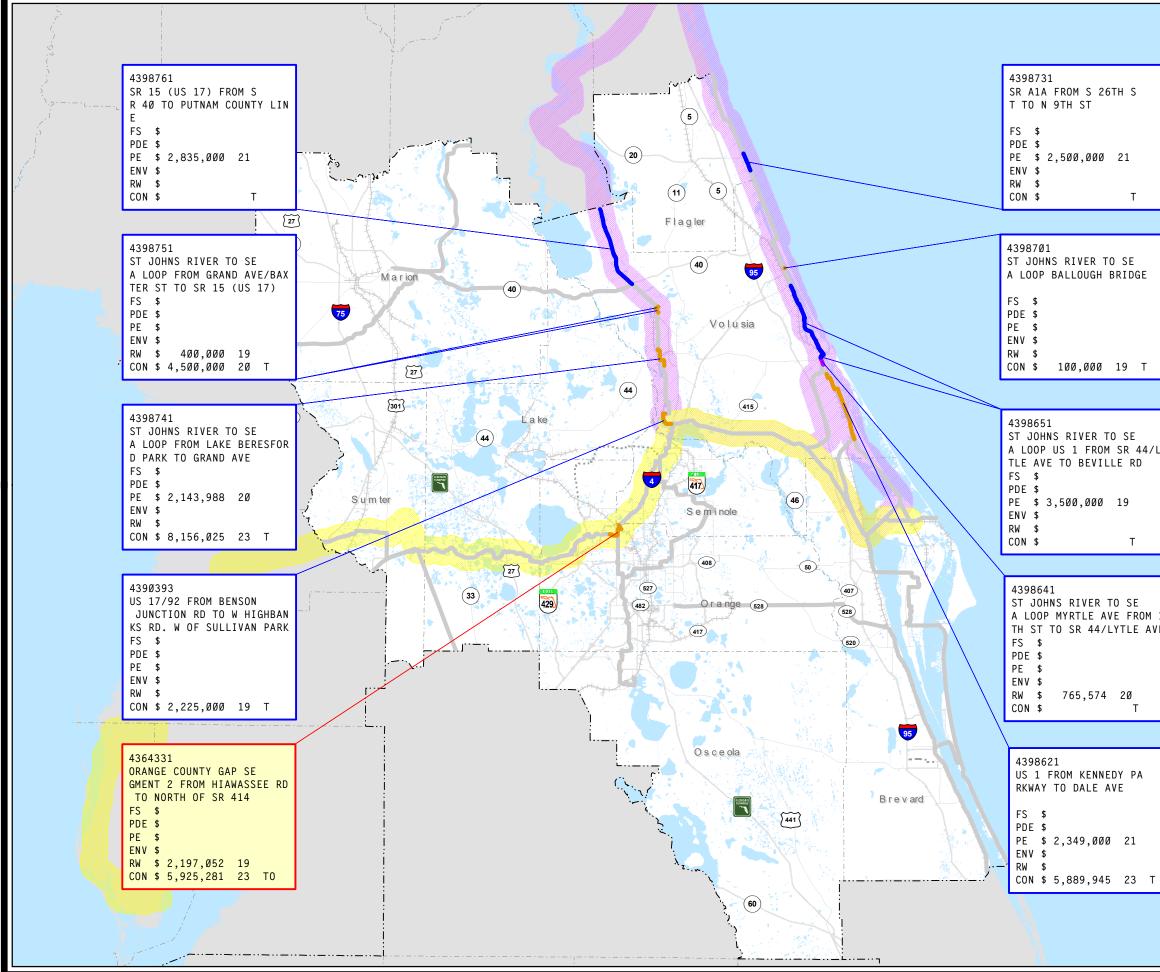
### NOTES

- (1) Tiers: C2C Coast to Coast; SJR2C St. Johns River to Sea Loop; IND Individual; (2) Project costs are subject to change;
- (4) SUN Trail allocations have "TLWR" as the fund code; (5) "Other State, Federal funds" are non-TLWR funds administered by FDOT;
- another state agency, etc.

### Projects



(3) In the IND category, an allocation to one project phase is not a guarantee of commitment to allocations for future phases;



_	STRATEGIC DEVELOPMENT								
	Shared-Use Nonmotorized (SUN) Trail Program								
	<b>District 5</b> State of Florida Department of Transportation Systems Implementation Office								
	Adopted Work Program								
]	(FY 2018/2019 through 2022/2023) as of July 1, 2018								
	LEGEND								
	Project Phase								
	Feasibility Study								
	Project Development & Environment								
	Preliminary Engineering								
٦	Right of Way								
	Construction + CEI								
	Two-mile Buffer of Coast To Coast								
	Two-mile Buffer of St. Johns River - to - Sea Loop								
	Item # Tag for Regional								
	Description								
	Phase, Dollar Amount Pel s 2007 18 and Fiscal Year Leave 19,2200 18 T								
	Description Description Tag for Regional Tag for Regional St. Johns River - to - Sea Loop Project								
ð	Phase, Dollar Amount and Fiscal Year								
,	Item # Tag for Individual rest source of short for a Project								
	Description No st Plase, Dollar Amount and Fiscal Year T = TLWR Funds								
	O = Other Funds L = Local Funds								
	(1) In the individual trail category, an allocation to one project phase is not a guarantee of								
	commitment to allocations for future phases. (2) Project costs are subject to change.								
	<ul> <li>(3) Projects are color coded by the last funded phase.</li> <li>(4) Project phases with funds committed under the past Adopted Work Program are control to the second s</li></ul>								
	not depicted. (5) As illustrated, the SUN Trail network is aligned to the adopted Florida Greenways and Trails System Priority Land Trail Network as of December 31, 2017.								
	Source: Florida Department of Transportation								
	-Systems Implementation Office								
	SUN Trail Network     Water								
	Highways ++ Railroads								
	Planned SIS roads County Boundaries								
	W Hiles								
	y Miles								



Dist	rict 6														Adop	ted Wo	ork Program
TIER	FM #	COUNTY			F	ISCAL YEAR				т	OTAL COST	BY PHASE			TOTAL SUN TRAIL	OTHER STATE, FEDERAL	TOTAL GRAND LOCAL TOTAL
NAME	ITEMSEG	NAME	FACILITY	2019	2020	2021	2022	2023	FS	PDE	PE	ENV	ROW	CON	FUNDS	FUNDS	FUNDS
IND	4166604	Miami-Dade	LUDLAM TRAIL SEGMENT A PHASE II FROM SW 50 TERRACE TO SW 64 TERRACE	\$0	\$0	\$8,000,000	\$0	\$0	\$0	\$0	\$0	\$0	\$0	\$8,000,000	\$8,000,000	\$0	\$0 \$8,000,000
IND	4355012	Miami-Dade	UNDERLINE SEGMENT A FROM SW 13 STREET TO SW 19 AVENUE	\$8,000,000	\$0	\$0	\$0	\$0	\$0	\$0	\$0	\$0	\$0	\$8,000,000	\$3,000,000	\$5,000,000	\$0 \$8,000,000
IND	4398991	Miami-Dade	BISCAYNE EVERGLADES GREENWAY FROM EAST MOWRY DRIVE TO SW 137 AVENUE	\$1,843,910	\$0	\$0	\$0	\$0	\$0	\$0	\$0	\$0	\$0	\$1,843,910	\$1,843,910	\$0	\$0 \$1,843,910
IND	4403031	Miami-Dade	ATLANTIC GREENWAY TRAIL FROM SOUTH POINTE PARK TO 87 TERRACE	\$1,000,000	\$0	\$0	\$0	\$0	\$0	\$0	\$0	\$0	\$0	\$1,000,000	\$1,000,000	\$0	\$0 \$1,000,000
			ANNUAL T	OTALS \$10,843,910	\$0	\$8,000,000	\$0	\$0	\$0	\$0	\$0	\$0	\$0	\$18,843,910	\$13,843,910	\$5,000,000	\$0 \$18,843,910

FGEND

Adopted Work Program

FY 2018/2019 thru 2022/2023 As of 7/1/2018

FS= Feasibility Study; Phase Group - 1 and Phase Type - all but 1 and 9;

PDE= Project Development Environmental; Phase Group - 2 and Phase Type - all but 1 and 9; PE= Preliminary Engineering; Phase Group - 3; Phase Type - all but 1 and 9; ENV= Environmental/Mitigation: Phase Group - C; Phase Type - all but 1 and 9;

ROW= Right-of-Way; Phase Group - 4 and all Phase Type - all but 1 and 9;

CON + CEI= Construction and Support (may include Grants); Phase Group - 5, 6 and Phase Type - all but 1 and 9.

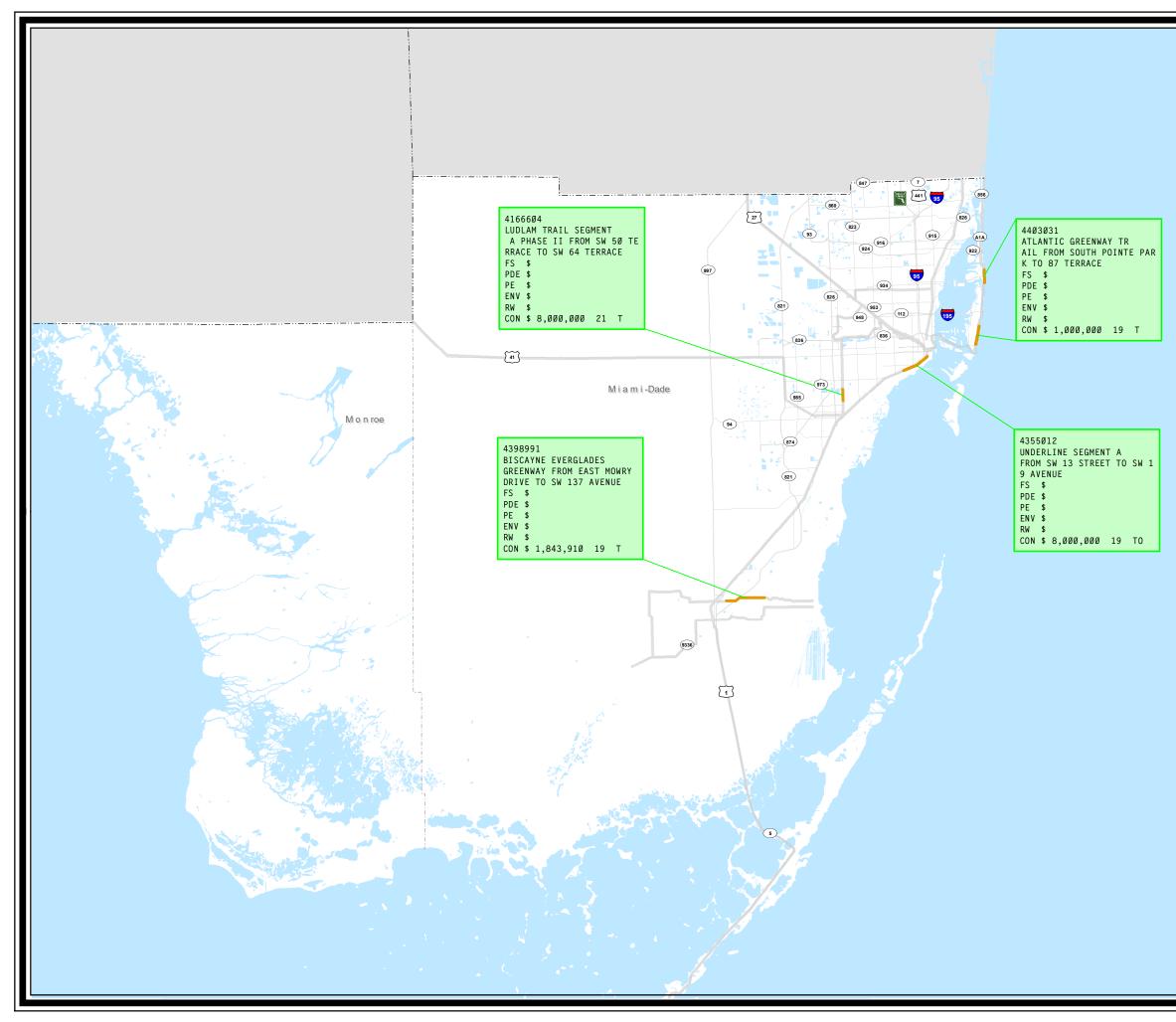
### NOTES

- (1) Tiers: C2C Coast to Coast; SJR2C St. Johns River to Sea Loop; IND Individual; (2) Project costs are subject to change;
- (4) SUN Trail allocations have "TLWR" as the fund code; (5) "Other State, Federal funds" are non-TLWR funds administered by FDOT;
- another state agency, etc.





(3) In the IND category, an allocation to one project phase is not a guarantee of commitment to allocations for future phases;



FDOT STRAT	EGIC DEVELOP						
Shared-Use Nonmotorized (SUN) Trail Program							
	District 6						
	la Department of T as Implementation	*					
Adopte	d Work I	Program					
(FY 201)	8/2019 through 2 as of July 1, 201	·					
LEGEND							
Project Phase							
Feasibility St	udy						
Project Deve	lopment & Enviro	onment					
Preliminary H	Engineering						
Right of Way							
Construction	+ CEI						
Two-mile B	uffer of Coast To	o Coast					
Two-mile B	uffer of St. Johns	s River - to - Sea Loop					
Item #	4398711 N BEACH ST FROM 350 FEET SOUTH OF 2ND ST TO 2	Tag for Regional Coast to Coast (C2C)					
Description Centre Phase, Dollar Amount	PE \$ 2,767 18 CON \$ 103,320 18 T	Project					
and Fiscal Year	4398711 N BEACH ST FROM 350	Tag for Regional					
Description	FEET SOUTH OF 2ND ST TO 2 ND ST PE \$ 2,767 18	St. Johns River - to - Sea Loop Project					
Phase, Dollar Amount and Fiscal Year Item #	CON \$ 103,320 18 T	Tan fan Individual					
Description	N BEACH ST FROM 350 FEET SOUTH OF 2ND ST TO 2 ND ST	Tag for Individual Project					
Phase, Dollar Amount and Fiscal Year	PE \$ 2,767 18 CON \$ 103,320 18 T	T = TLWR Funds O = Other Funds L = Local Funds					
(1) In the individual trail category, commitment to allocations for (2) Project costs are subject to ct (3) Projects are color coded by th (4) Project phases with funds con	future phases. nange. e last funded phase.	oject phase is not a guarantee of Adopted Work Program are					
not depicted. (5) As illustrated, the SUN Trail n Trails System Priority Land Tr Source:							
Florida Department of Transporta -Systems Implementation Office							
Existing Conditions							
SUN Trail Network		Water					
<ul> <li>Highways</li> <li>Planned SIS roads</li> </ul>		<ul> <li>Railroads</li> <li>County Boundaries</li> </ul>					
	4.25 0	8.5					
<b>****</b> **   <b>***</b>	4.23 0 Mile						
Ś		VorkProgram Vidopted 2018/MXDISUN Trail/WPA_d6.mxd					



Dis	trict 7														Adop	ted Wo	rk Pro	gram
TIER	FM#	COUNTY		FISCAL YEAR			FISCAL YEAR TOTAL COST BY PHASE						TOTAL SUN TRAIL	OTHER STATE, FEDERAL	TOTAL LOCAL	GRAND TOTAL		
NAME	ITEMSEG	NAME	FACILITY	2019	2020	2021	2022	2023	FS	PDE	PE	ENV	ROW	CON	FUNDS	FUNDS	FUNDS	
C2C	4357201	Hernando	GOOD NEIGHBOR TRL CONNECTOR FM W OF SUNCOAST PKWY TO SR 50/CORTEZ BLVD	\$2,239,221	\$5,082,979	\$0	\$0	\$0	\$0	\$0	\$0	\$0	\$2,239,221	\$5,082,979	\$6,692,920	\$629,280	\$0	\$7,322,200
C2C	4372642	Hernando	GOOD NEIGHBOR TRAIL GAP FR W OF SR 50/CORTEZ BLVD TO GOOD NEIGHBOR TR	\$3,027,970	\$3,122,030	\$0	\$16,385,891	\$0	\$0	\$150,000	\$0	\$0	\$6,000,000	\$16,385,891	\$20,762,064	\$1,773,827	\$0	\$22,535,891
IND	4373491	Citrus	WITHLACOOCHEE-DUNNELLON TRAIL CONNECTOR FM N END WITHLA. TO S END DUNN	\$5,944,402	\$0	\$0	\$0	\$0	\$0	\$0	\$0	\$0	\$0	\$5,944,402	\$3,178,428	\$2,765,974	\$0	\$5,944,402
IND	4374981	Pinellas	SR 60(CCAMPBELL) PEDESTRIAN OVERPASS FM CCAMPBELL TRL TO BAYSHORE TRL	\$1,127,233	\$0	\$0	\$0	\$6,334,660	\$0	\$0	\$1,127,233	\$0	\$0	\$6,334,660	\$1,127,233	\$6,334,660	\$0	\$7,461,893
			ANNUAL TOTALS	\$ \$12,338,826	\$8,205,009	\$0	\$16,385,891	\$6,334,660	\$0	\$150,000	\$1,127,233	\$0	\$8,239,221	\$33,747,932	\$31,760,645	\$11,503,741	\$0	\$43,264,386

FGEND

Adopted Work Program

FY 2018/2019 thru 2022/2023 As of 7/1/2018

FS= Feasibility Study; Phase Group - 1 and Phase Type - all but 1 and 9;

PDE= Project Development Environmental; Phase Group - 2 and Phase Type - all but 1 and 9; PE= Preliminary Engineering; Phase Group - 3; Phase Type - all but 1 and 9; ENV= Environmental/Mitigation: Phase Group - C; Phase Type - all but 1 and 9;

ROW= Right-of-Way; Phase Group - 4 and all Phase Type - all but 1 and 9;

CON + CEI= Construction and Support (may include Grants); Phase Group - 5, 6 and Phase Type - all but 1 and 9.

### NOTES

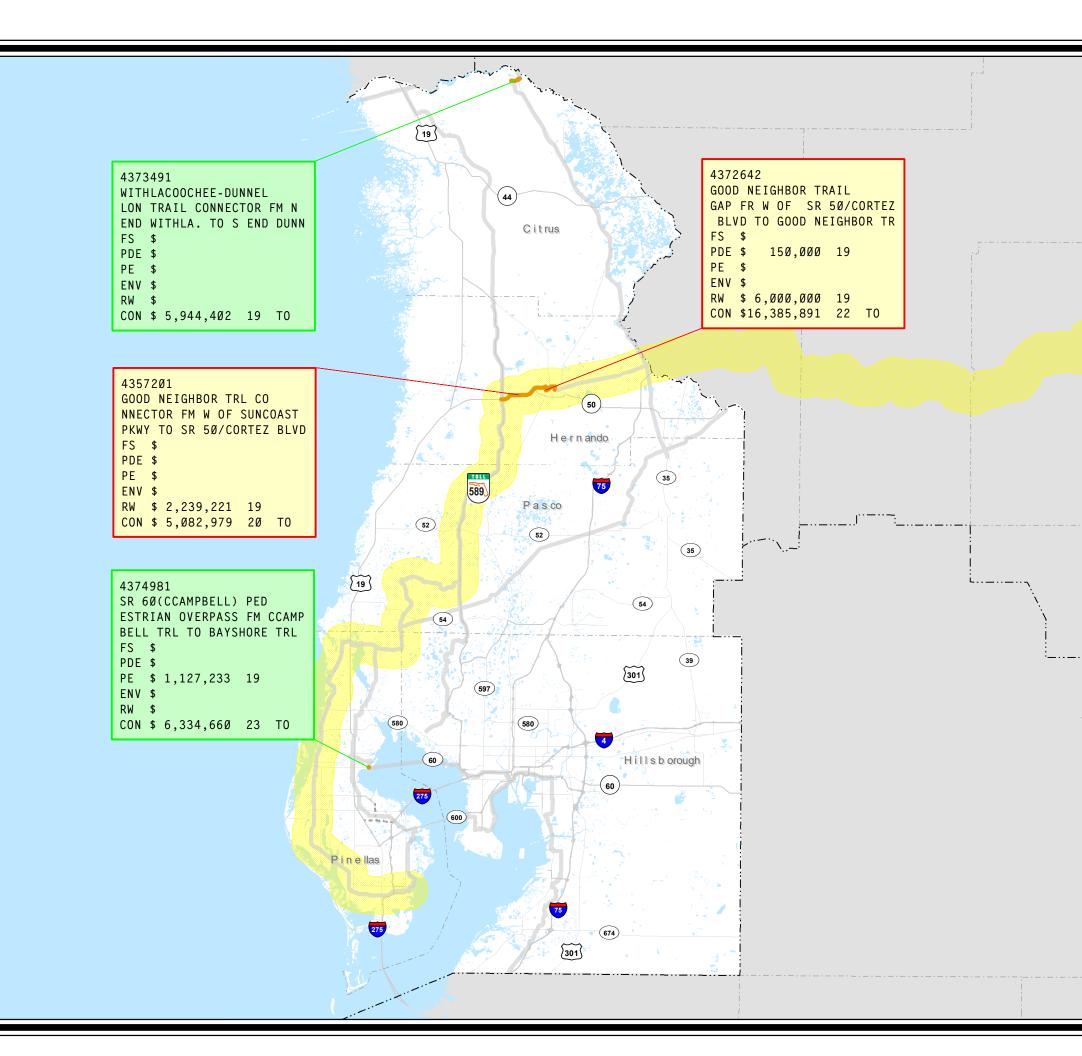
- (1) Tiers: C2C Coast to Coast; SJR2C St. Johns River to Sea Loop; IND Individual; (2) Project costs are subject to change;
- (4) SUN Trail allocations have "TLWR" as the fund code; (5) "Other State, Federal funds" are non-TLWR funds administered by FDOT;
- another state agency, etc.

State of Florida Department of Transportation

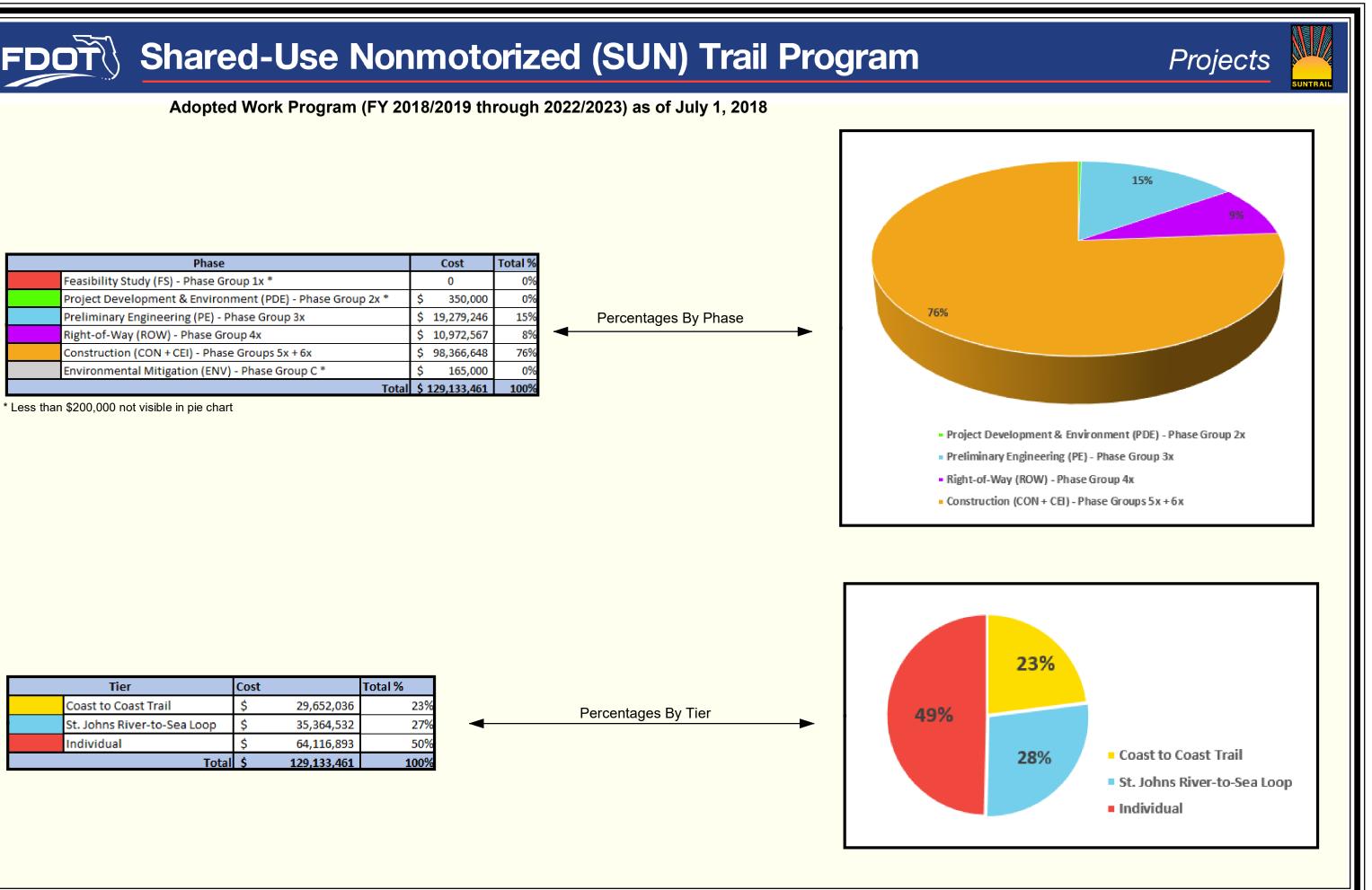
## Projects



(3) In the IND category, an allocation to one project phase is not a guarantee of commitment to allocations for future phases;



 	STRATEGIC DEVELOPMENT								
	Shared-Use Nonmotorized (SUN) Trail Program								
	District 7								
	State of Florida Department of Transportation Systems Implementation Office								
	Adopted Work Program								
	(FY 2018/2019 through 2022/2023) as of July 1, 2018								
	- LEGEND								
	Project Phase								
	Feasibility Study								
	Project Development & Environment								
	Preliminary Engineering								
	Right of Way								
	Construction + CEI								
	Two-mile Buffer of Coast To Coast								
	Two-mile Buffer of St. Johns River - to - Sea Loop								
	liem # 498711 Teg for Degional								
	Term # Transformer representation Transformer re								
	Phase, Dollar Amount PE \$ 2767 18 and Fiscal Year								
	Item # Tag for Regional NetEACH ST FROM 350 PEET SOUTHOF 2NOSTTO2 Description St. Johns River - to - Sea Loop Project								
	Description Project Phase, Dollar Amount and Fiscal Year								
	Item # 4396711 NEECHST FROM 350 FEET SOUTH OF ZNOSTTO2 Project								
—	Description Description Prise, Dollar Amount and Fiscal Year Cons 163220 18 T T = TLWR Funds								
ر. ر	O = Other Funds L = Local Funds								
	<ol> <li>In the individual trail category, an allocation to one project phase is not a guarantee of commitment to allocations for future phases.</li> <li>Project costs are subject to change.</li> <li>Projects are color coded by the last funded phase.</li> <li>Project phases with funds committed under the past Adopted Work Program are not depicted.</li> <li>As illustrated, the SUN Trail network is aligned to the adopted Florida Greenways and Trails System Priority Land Trail Network as of December 31, 2017.</li> </ol>								
	Source: Florida Department of Transportation -Systems Implementation Office								
	Existing Conditions								
	SUN Trail Network Water								
	Highways ++ Railroads								
	Planned SIS roads     County Boundaries								
	Miles								
	Document Path: 1COdataIshares/C0ISD/OTPP/Planning/SISProgRecurring/SunTrails/GS/Mapping/WorkProgram/Adopted/2018/MD/SUNTrailWPA_d7.mxd								



	Tier	Cost		Total %
	Coast to Coast Trail	\$	29,652,036	23%
1	St. Johns River-to-Sea Loop	\$	35,364,532	27%
	Individual	\$	64,116,893	50%
	Total	Ś	129,133,461	100%

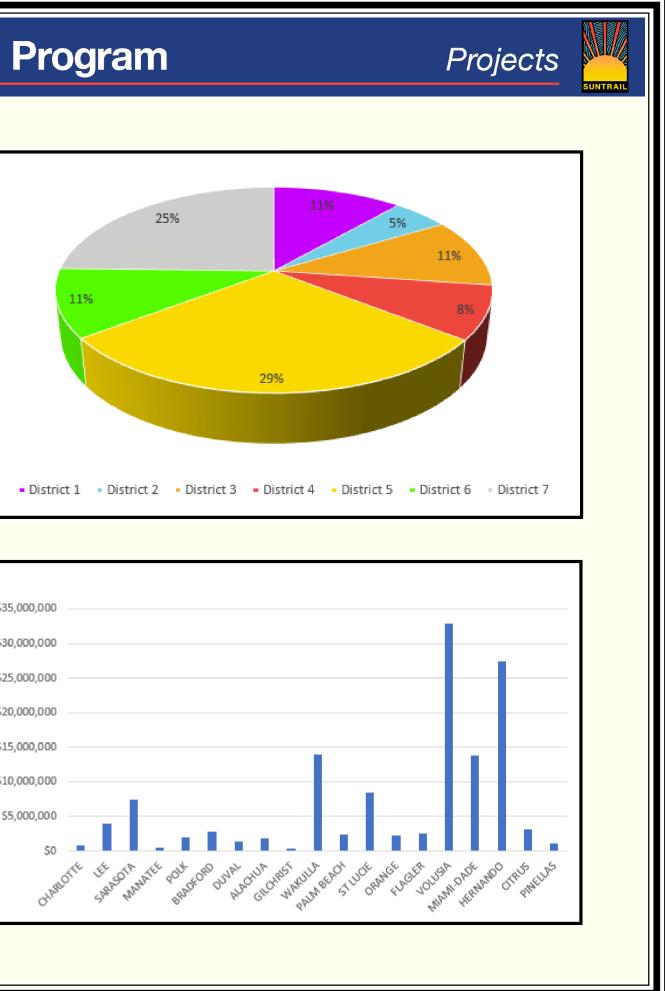


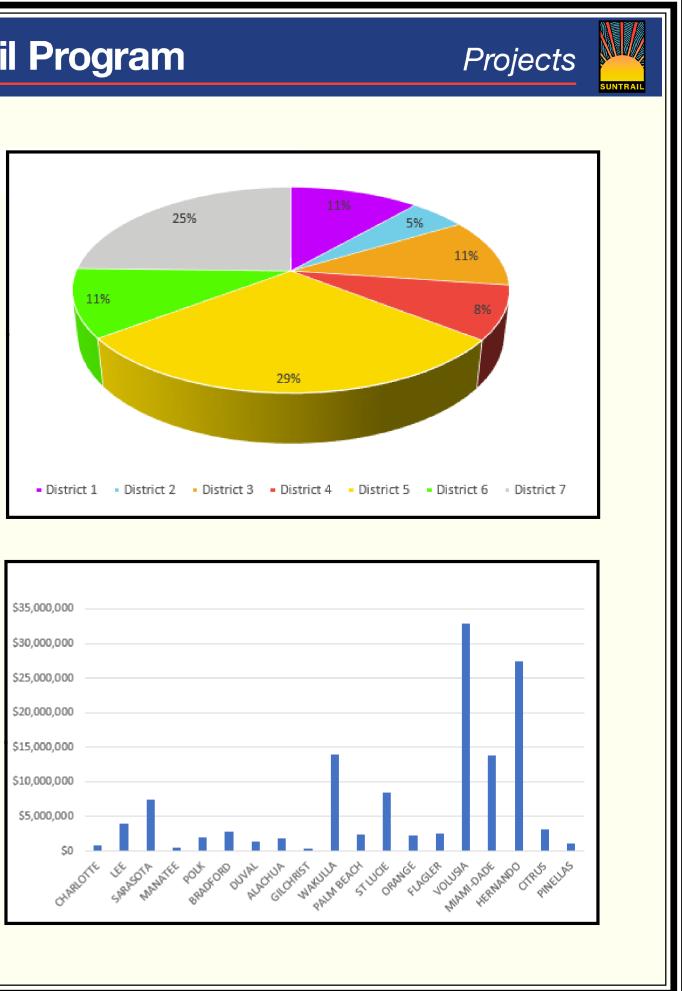
### Adopted Work Program (FY 2018/2019 through 2022/2023) as of July 1, 2018

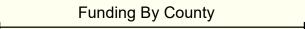
District	Cost	Total %
District 1	\$ 14,753,185	11%
District 2	\$ 6,442,364	5%
District 3	\$ 13,948,454	11%
District 4	\$ 10,823,319	8%
District 5	\$ 37,561,584	29%
District 6	\$ 13,843,910	11%
District 7	\$ 31,760,645	25%
Total	\$ 129,133,461	100%

District	County Name	Cost
D1	CHARLOTTE	\$782,000
D1	LEE	\$3,960,074
D1	SARASOTA	\$7,500,000
D1	MANATEE	\$511,111
D1	POLK	\$2,000,000
D2	BRADFORD	\$2,871,000
D2	DUVAL	\$1,410,151
D2	ALACHUA	\$1,811,213
D2	GILCHRIST	\$350,000
D3	WAKULLA	\$13,948,454
D4	PALM BEACH	\$2,334,000
D4	ST LUCIE	\$8,489,319
D5	ORANGE	\$2,197,052
D5	FLAGLER	\$2,500,000
D5	VOLUSIA	\$32,864,532
D6	MIAMI-DADE	\$13,843,910
D7	HERNANDO	\$27,454,984
D7	CITRUS	\$3,178,428
D7	PINELLAS	\$1,127,233
	TOTAL	\$129,133,461









Florida Department of Transportation SUN Trail Program 605 Suwannee Street, MS 19 Tallahassee, Florida 32399-0450

